



Article Analysis of Roadkill on the Korean Expressways from 2004 to 2019

Minkyung Kim, Hyomin Park and Sangdon Lee *

Department of Environmental Science and Engineering, College of Engineering, Ewha Womans University, Seoul 120-750, Korea; enviecol@ewha.ac.kr (M.K.); hyomin@ewhain.net (H.P.) * Correspondence: lsd@ewha.ac.kr; Tel.: +82-2-3277-3545; Fax: +82-2-3277-3275

Abstract: Expressways in Korea are high-speed traffic roads connecting important cities. Road infrastructure continues to expand to accommodate the increase in traffic volume associated with the growth of industry and tourism. Here, data on 36,863 roadkill events that occurred on expressway routes managed by the Korea Expressway Corporation between 2004 and 2019 were analyzed. Characterizing patterns of roadkill is important for prioritizing roadkill mitigation measures. We identified consistently increasing or decreasing trends using Mann–Kendall statistics and Sen's slope. Roadkill was most common in Gangwon Province and was concentrated between May and June and between October and December. Water deer (*Hydropotes inermis*) was the most common road-killed species. The trend analysis revealed a statistically significant decline in Gangwon Province and a statistically significant increase in the Capital Area and Chungnam Province. There was a significant increase in wild boar (*Sus scrofa*) roadkill in the first and fourth quarters. Mitigation measures are needed for regions and species showing increasing trends, including water deer in the first to third quarters, periods for which no decline in water deer roadkill was noted.



Citation: Kim, M.; Park, H.; Lee, S. Analysis of Roadkill on the Korean Expressways from 2004 to 2019. *Int. J. Environ. Res. Public Health* **2021**, *18*, 10252. https://doi.org/10.3390/ ijerph181910252

Academic Editor: Paul B. Tchounwou

Received: 24 August 2021 Accepted: 23 September 2021 Published: 29 September 2021

Publisher's Note: MDPI stays neutral with regard to jurisdictional claims in published maps and institutional affiliations.



Copyright: © 2021 by the authors. Licensee MDPI, Basel, Switzerland. This article is an open access article distributed under the terms and conditions of the Creative Commons Attribution (CC BY) license (https:// creativecommons.org/licenses/by/ 4.0/). Keywords: wildlife vehicle collision; road-kill; reduction measure; time series; Mann-Kendall trend

1. Introduction

Roads are a major cause of animal mortality worldwide [1]. The length of roads in Korea has continually increased since construction was first initiated, reaching 111,314 km in 2019 (www.stat.molit.go.kr, accessed on 22 September 2021). Expressways in Korea, which are major roads providing high-speed transportation exclusively for automobiles (www.ex.co.kr, accessed on 22 September 2021), connect important cities. A total of 4767 km of expressways were newly extended in 2019, and the length of these expressways continues to increase annually (www.stat.molit.go.kr, accessed on 22 September 2021). With the expansion of road infrastructure and the growth of the leisure and tourism industry, the traffic volume of expressways continues to increase. The construction of roads creates barriers to dispersal between habitats, and as more drivers use these roads, the number of animals killed by direct collisions with vehicles increases [2].

Studies of wildlife roadkill in Korea were first published in the early 2000s [3,4]. The Korea Expressway Corporation's roadkill statistics for expressways were released in 2004; since then, roadkill has become a major social concern. Animal mortality on expressways has a major impact on ecosystems across Korea, including reducing biodiversity and damaging ecosystem health [5,6]. In addition, roadkill occurring on high-speed roads can even lead to large-scale vehicle accidents, and the resulting material damage can be quite large. Therefore, accurate roadkill data need to be obtained to aid the development of management and roadkill mitigation measures.

The Korea Expressway Corporation has been analyzing all mammalian roadkill accidents occurring on Korean expressways since 2004. Efforts are being made to reduce the frequency of roadkill on expressways, such as through the construction of fences that physically block the entry of animals onto roads, ecological pathways connecting wild animal habitats, and signs warning drivers of wildlife-crossing hotspots [7]. Despite these measures, animals continue to be killed on expressways.

The 15 years of roadkill data collected by the Korea Expressway Corporation from 2004 to 2019 provide important insights into patterns of road mortality on expressways in Korea. Analysis of temporal changes in roadkill frequency, along with the factors associated with roadkill accidents, could generate insights that could be used to prevent future accidents and help prioritize the implementation of different mitigation measures.

Here, patterns of roadkill on expressways in Korea were analyzed using this 15-year data set collected by the Korea Expressway Corporation. This analysis was used to develop and identify priority management targets. The results of our analysis of patterns of animal roadkill on expressways in Korea will aid the establishment of effective roadkill prevention measures.

2. Materials and Methods

The roadkill analyzed in this study was limited to routes (4151 km as of 2019) managed by the Korea Expressway Corporation and included high-speed national expressways defined in the Road Service Manual of the Ministry of Land, Infrastructure, and Transport. The roadkill data were collected by the Safety Patrols of the Korea Expressway Corporation. They recorded the number of roadkill events and details of the carcasses encountered during daily patrols of the expressway (three shifts a day). The location of expressway routes and the division of regions managed by the Korea Expressway Corporation are shown in Figure 1. Data on wild animal traffic accidents occurring on high-speed national expressways from 2004 to 2019 were provided by the Korea Expressway Corporation. We first examined annual changes in the 36,863 roadkill events recorded on the expressways, including patterns of roadkill by region, by species, and by month.

Next, we analyzed the occurrence of roadkill over time using time series roadkill data on expressways over the 15-year period. In this study, the seasonal Mann–Kendall Test was used to quantitatively analyze the pattern of monthly roadkill data with seasonality, and the Mann–Kendall test was used to assess the yearly pattern for each month. The Mann– Kendall test is a statistical method widely used to detect patterns; it is a nonparametric method used to detect increasing or decreasing trends [8,9]. Since this method was first proposed by Mann [10], the covariance matrix of Mann–Kendall statistics was developed by Dietz and Killeen [11], and this method can be applied to data showing seasonal fluctuations [12]. In addition, trends can be quantified by calculating the Sen's slope, a non-parametric method that evaluates the slope of the data.

The statistic *S* can be obtained by Equation (1):

$$S = \sum_{k=1}^{n-1} \sum_{j=k+1}^{n} sign(x_j - x_k)$$

where : sign $(x_j - x_k) = \begin{cases} 1 & if \ x_j - x_k > 0 \\ 0 & if \ x_j - x_k = 0 \\ -1 & if \ x_j - x_k < 0 \end{cases}$ (1)

and the test statistic Z is denoted by Equation (2).

$$Z = \begin{cases} \frac{S-1}{\sqrt{VAR(S)}} & \text{if } S > 0\\ 0 & \text{if } S = 0\\ \frac{S+1}{\sqrt{VAR(S)}} & \text{if } S < 0 \end{cases}$$
(2)

If Z > 0, the trend is increasing; if Z < 0, the trend is decreasing. Given a confidence level α , a statistically significant trend is observed if $|Z| > Z(1-\alpha/2)$, where $Z(1-\alpha/2)$ is the corresponding value of $p = \alpha/2$, which follows the standard normal distribution. In this study, 0.05 confidence levels were used.

The magnitude of the time series trend was evaluated using a simple non-parametric procedure developed by Sen [13]. The trend was calculated by Equation (3), where β is the Sen's slope estimate.

$$\beta = \operatorname{Median}\left(\frac{x_j - x_i}{j - i}\right), \ j > i \tag{3}$$

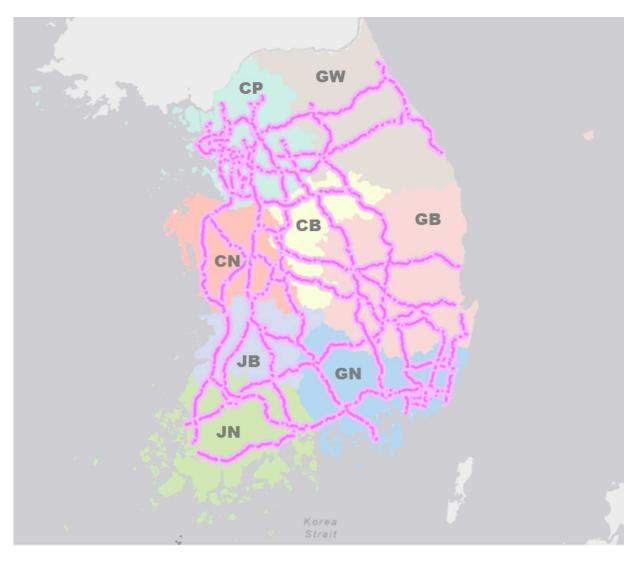


Figure 1. A map of the distribution of expressway and location of eight administrative districts in Korea where expressways are located. CP: Capital area, GW: Gangwon province, CN: Chungnam province, CB: Chungbuk province, JB: Jeonbuk province, GB: Gyeongbuk province, JN: Jeonnam province, GN: Gyeongnam province.

3. Results

3.1. Roadkill Statistics from 2004 to 2019

3.1.1. Temporal Variation in Roadkill

The total number of animal accidents that occurred on expressways nationwide from 2004 to 2019 was 36,863 (Table 1). The highest numbers of animal road accidents were observed in 2004 (2436), 2005 (3241), and 2007 (3216). From 2008 to 2015, roadkill frequency decreased in a gradual fluctuating manner; it then decreased after 2015, reaching a minimum in 2019 (1561). Despite the continued expansion of expressways, the number of roadkill events has decreased.

Species	'04	' 05	' 06	' 07	'08	' 09	'10	'11	'12	'13	'14	'15	'16	'17	'18	'19	Total
Hydropotes inermis	1131	1779	1821	2167	1557	1490	1739	1914	1996	1939	1824	2302	1990	1643	1449	1304	28,045
Nyctereutes procy- onoides	798	876	820	777	456	258	229	225	225	146	98	86	78	69	45	60	5246
Lepus coreanus	344	366	196	199	158	68	51	35	31	13	17	4	12	10	4	3	1511
Sus scrofa								68	43	31	48	96	115	115	90	143	749
Meles leucurus	37	69	24	21	23	17	14	17	26	28	20	17	22	19	18	29	401
Mustela sibirica	42	62	46	24	51	27	12	9	5	5	8	5	6		6	3	311
Prionailurus bengalensis	9	26	27	14	34	33	15	27	21	17	12	13	5	8	3	8	272
others	75	63	26	14	7	2	9	12	13	9	12	22	19	20	15	10	328
Total	2436	3241	2960	3216	2286	1895	2069	2307	2360	2188	2039	2545	2247	1884	1630	1560	36,863

Table 1. 2004–19 Changes in the total number of roadkills by species on expressways in Korea.

(water deer [Hydropotes inermis], raccoon dog [Nyctereutes procyonoides], Korean hare [Lepus coreanus], wild boar [Sus scrofa], Asian badger [Meles leucurus], Siberian weasel [Mustela sibirica] and leopard cat [Prionailurus bengalensis]).

3.1.2. Spatial Variation in Roadkill

Figure 2 shows the number and proportion of animal accidents occurring in different regions between 2004 and 2019 (Figure 2). The number of animal car accidents in Gangwon Province was over 7000 (19.2%); this was followed by Chungnam Province including Daejeon (17.8%), Chungbuk Province (16.3%), Jeonbuk Province (14.9%), Jeonnam Province including Gwangju (9.6%), Gyeongbuk Province including Daegu (9.2%), Gyeongnam Province including Busan (7.4%), and the Capital Area (5.6%).

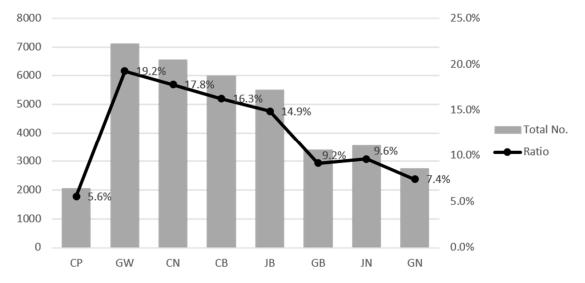
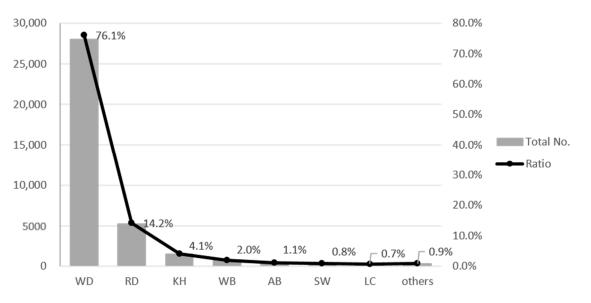


Figure 2. Total number and percentage (%) of roadkills by region on expressways in Korea between 2004–2019. (CP: Capital area, GW: Gangwon province, CN: Chungnam province, CB: Chungbuk province, JB: Jeonbuk province, GB: Gyeongbuk province, JN: Jeonnam province, GN: Gyeongnam province).

3.1.3. Interspecific Variation in Roadkill

Figure 3 shows the number and proportion of different species road-killed on expressways between 2004 and 2019. Out of 36,863 total roadkill events, water deer (*Hydropotes inermis*) accounted for 28,045 events (76.1%) (Figure 3). Water deer is the most common wild animal species in Korea, and water deer roadkill is common along roads throughout Korea, including national roads, expressways, and smaller rural roads [14]. The next most common road-killed animals were the raccoon dog (*Nyctereutes procyonoides*) (14.2%),



the Korean hare (*Lepus coreanus*) (4.1%), wild boar (*Sus scrofa*) (2.0%), the Asian badger (*Meles leucurus*) (1.1%), the Siberian weasel (*Mustela sibirica*) (0.8%), and the Leopard cat (*Prionailurus bengalensis*) (0.7%).

Figure 3. Total number and percentage (%) of roadkills by species on expressways in Korea in 2004–2019. (WD: Water deer, RD: raccoon dog, KH: Korean hare, WB: wild boar, AB: Asian badger, SW: Siberian weasel, LC: Leopard cat).

3.1.4. Monthly Variation in Roadkill

Roadkill was highest in May (7780, 21.1%), followed by June (5987, 16.2%), October (9.8%), December (8.0%), November (8.0%), April (7.7%), July (6.6%), September (5.5%), January (5.1%), August (4.7%), March (3.8%), and February (3.4%) (Figure 4). Approximately 37% of all roadkill accidents occurred on Korean expressways in May and June; approximately 26% of roadkill accidents occurred between October and December.

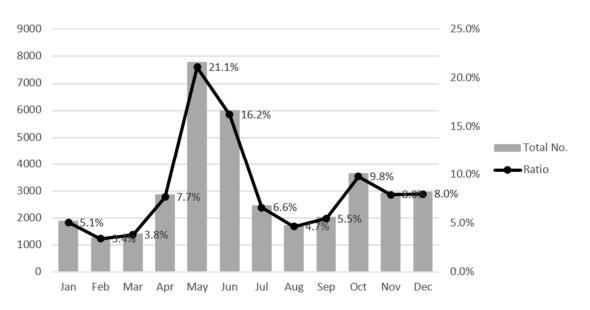


Figure 4. Total number and percentage (%) of roadkills by month on expressways in Korea in 2004–2019. (Jan: January, Feb: February, Mar: March, Apr: April, Jun: June, Jul: July, Aug: August, Sep: September, Oct: October, Nov: November, Dec: December).

3.2. Analysis of Temporal Variation in Roadkill over 15 Years

3.2.1. Patterns of Roadkill by Region

As the total number of roadkill events decreased over the 15-year period (Table 1), we expected that this would be accompanied by a decrease in roadkill across regions over this time period. However, the patterns of roadkill among regions varied (Figure 5). The seasonal Mann–Kendall analysis showed that there was a significant decrease in roadkill in most regions, but significant increases were noted in the Capital Area and Chungnam Province (Table 2). In addition, the Sen's slope values of the Capital Area and Chungnam Province were 0.249 and 0.379, respectively, indicating that the rate of increase in Chungnam Province was greater (Table 2). This pattern may be related to local conditions such as the opening of new routes or the density of animal species; special roadkill prevention measures need to be implemented in these two areas where collisions with animals are increasing.

Region	<i>p</i> -Value	S	Trend	Sen's Slope
СР	<0.0001	407.000	upward	0.249
GW	<0.0001	-442.000	downward	-0.939
CN	0.001	246.000	upward	0.379
СВ	0.030	-167.000	downward	-0.425
JB	<0.0001	-582.000	downward	-1.44
GB	<0.0001	-711.000	downward	-1.321
JN	<0.0001	-694.000	downward	-1.546
GN	<0.0001	-427.000	downward	-0.458

Table 2. Seasonal Mann-Kendall trend analysis for each region.

Bold text are significant results, and red text indicates an increasing trend.

3.2.2. Patterns of Roadkill by Species

Although the number of roadkill events decreased over the 15-year period, there was variation in the patterns of roadkill among species (Figure 6, Table 3). Significant reductions were observed in all animals, with the exception of water deer and wild boar. The highest slopes were observed for raccoon dogs (-3), Korean hares (-1), and Siberian weasels (-0.201). No significant pattern was noted for water deer. However, a significant increase in wild boar roadkill since 2011 was noted. There is thus a need for measures to be implemented to mitigate the increase in wild boar roadkill. Roadkill mitigation measures should also be implemented for water deer, which was the most frequently road-killed animal.

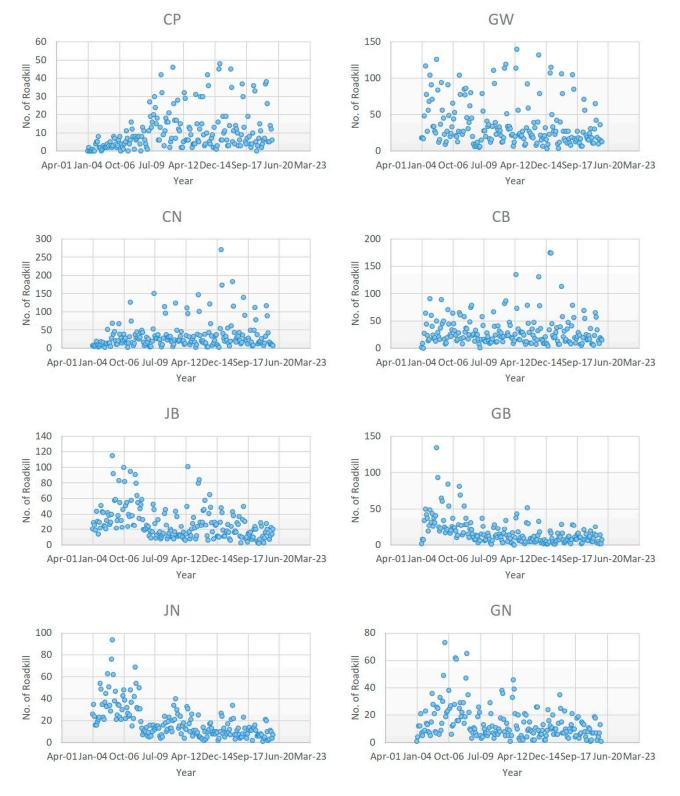


Figure 5. Distribution of expressway roadkills by region in 2004–2019 (CP: Capital area, GW: Gangwon province, CN: Chungnam province, CB: Chungbuk province, JB: Jeonbuk province, GB: Gyeongbuk province, JN: Jeonnam province, GN: Gyeongnam province).

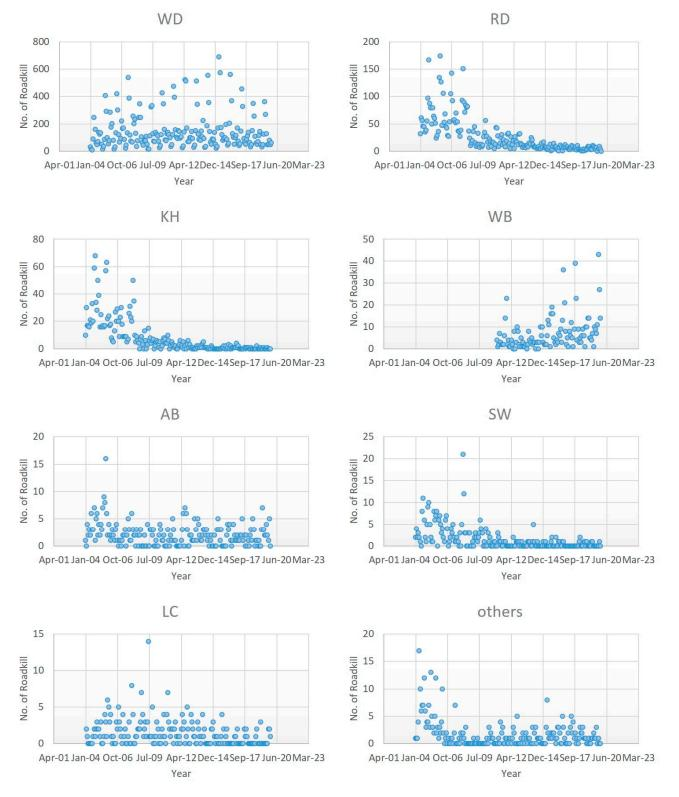


Figure 6. Distribution of expressway roadkills by species in 2004–2019(WD: Water deer, RD: Raccoon dog, KH: Korean Hare, WB: Wild boar, AB: Asian Badger, SW: Siberian Weasel, LC: Leopard Cat).

Species	<i>p</i> -Value	S	Trend	Sen's Slope
water deer	0.231	93.000	no trend	-
raccoon dog	<0.0001	-1059.000	downward	-3
Korean hare	<0.0001	-963.000	downward	-1
wild boar	<0.0001	157.000	upward	0.561
Asian Badger	0.014	-182.000	downward	0.000
Siberian Weasel	<0.0001	-617.000	downward	-0.201
Leopard Cat	<0.0001	-301.000	downward	0.000
Others	0.002	-222.000	downward	0.000

Table 3. Seasonal Mann-Kendall trend analysis for each species.

Bold text are significant results, and red text indicates an increasing trend.

3.2.3. Monthly Roadkill Patterns

The above analysis of the roadkill frequency by month revealed a clear monthly pattern. The pattern of animal accidents by month from 2004 to 2019 is shown in Figure 7. Clear decreases were observed in January, February, and from August to November; no patterns were observed for the other months (Table 4). The magnitude of the decline (i.e., the Sen's slope value) was -19.350, -11.917, -9.573, -6.786, -5.833, and -4.663 for October, November, September, January, February, and August, respectively. The decrease in October was the most pronounced among all months. Thus, special mitigation measures need to be implemented for months in which roadkill has not decreased, including March, April, May, June, July, and December. Roadkill is highly concentrated in May and June (Figure 4); this, coupled with the fact that no decrease in roadkill frequency was noted for these months during the 15-year period, indicates that there is a pressing need to implement mitigation measures to reduce roadkill frequency in these months.

Table 4. Mann–Kendall trend analysis for month.

Month	<i>p</i> -Value	S	Trend	Sen's Slope
January	0.043	-46.000	downward	-6.786
February	0.001	-73.000	downward	-5.833
March	0.058	-43.000	no trend	-
April	0.928	-3.000	no trend	-
May	0.444	18.000	no trend	-
June	0.589	13.000	no trend	-
July	0.620	-12.000	no trend	-
August	0.003	-66.000	downward	-4.663
September	0.000	-83.000	downward	-9.573
October	0.001	-78.000	downward	-19.350
November	0.010	-58.000	downward	-11.917
December	0.163	-32.000	no trend	-

Bold text are significant results.

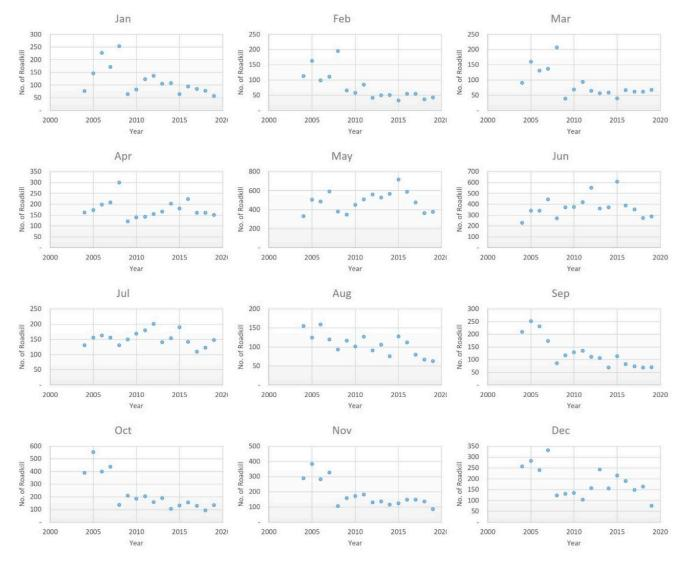


Figure 7. Distribution of expressway roadkills by month over 2004–2019.

3.2.4. Quarterly Roadkill Patterns

Seasonal changes in animal activity, especially movements such as dispersal after mating and childbirth, can affect seasonal roadkill patterns [15,16]. Consequently, we examined patterns of roadkill among species and quarters (Table 5). Overall, there was a significant decrease in roadkill in the first, third, and fourth quarters. This indicates that the second quarter is most in need of roadkill mitigation measures. A significant decrease in vater deer roadkill was observed in the fourth quarter. Significant decreases in raccoon, wild rabbit, and weasel roadkill were observed in all quarters. There was a significant increase in wild boar roadkill in the first and fourth quarters. Thus, there was much variation in roadkill patterns among species and quarters. Mitigation measures are most needed for periods showing increases in roadkill and species for which roadkill frequency is not decreasing.

Species		<i>p</i> -Value	S	Trend	Slope
	1Q	0.003	-66.000	downward	-16.938
	2Q	0.620	12.000	no trend	-
All species –	3Q	0.001	-74.000	downward	-16.839
_	4Q	0.002	-69.000	downward	-37.125
	1Q	0.224	28.000	no trend	-
-	2Q	0.224	28.000	no trend	-
water deer –	3Q	0.652	11.000	no trend	-
_	4Q	0.012	-57.000	downward	-16.350
	1Q	<0.0001	-90.000	downward	-11.583
	2Q	<0.0001	-92.000	downward	-7.397
raccoon dog –	3Q	<0.0001	-106.000	downward	-10.833
_	4Q	<0.0001	-104.000	downward	-11.958
	1Q	0.000	-87.000	downward	-4.522
-	2Q	<0.0001	-92.000	downward	-2.528
Korean hare –	3Q	<0.0001	-97.000	downward	-2.000
_	4Q	<0.0001	-99.000	downward	-4.231
	1Q	0.033	21.000	upward	0.838
	2Q	0.114	16.000	no trend	-
wild boar –	3Q	0.118	16.000	no trend	-
_	4Q	0.048	20.000	upward	6.500
	1Q	0.236	-27.000	no trend	-
Asian	2Q	0.172	31.000	no trend	-
Badger	3Q	0.160	-32.000	no trend	-
_	4Q	0.273	-25.000	no trend	-
	1Q	0.002	-69.000	downward	-0.750
Siberian	2Q	0.000	-80.000	downward	-0.615
Weasel	3Q	0.002	-68.000	downward	-0.690
-	4Q	0.001	-71.000	downward	-0.333
	1Q	0.055	-43.000	no trend	-
-	2Q	0.079	-39.000	no trend	-
leopard Cat –	3Q	0.048	-44.000	no trend	-
_	4Q	0.050	-44.000	no trend	-
	1Q	0.151	-32.000	no trend	-
-	2Q	0.277	-25.000	no trend	-
others –	3Q	0.489	16.000	no trend	-
_	4Q	0.552	-14.000	no trend	

 Table 5. Mann–Kendall trend analysis for each species by quarter.

4. Discussion

Korea is continuously expanding its road infrastructure to accommodate the growth of the population and industry. Ungulate populations are also increasing in many countries because of changes in the number of large predators, hunting and wildlife management practices [17], and landscape structure [18-20]. As this is thought to be a general trend, the

frequency of roadkill in Korea is likely to increase. However, fences have been installed on expressways in Korea to reduce the frequency of roadkill; as of 2020, fences have been installed in more than 50% of all expressways (Korea Expressway Corporation). The clear decrease in roadkill from 2004 to 2019 likely stems from the implementation of these mitigation measures, but the rate of decrease has recently slowed. Thus, reducing roadkill frequency further will require implementing measures that target priority periods, regions, and species.

As a result of roadkill statistics from 2004 to 2019, Gangwon Province with lots of forest region had the highest number of roadkill accidents, and water deer roadkill accounted for the largest proportion of roadkill accidents. In addition, May and June were the months during which most accidents occurred. According to Jakubas [21], that the highest number of mammal roadkill occurs in spring can be explained mainly by breeding activities, including roe deer parturition. Born in the previous year, baby deer wander irregularly to find new areas to abandon their family groups and settle in [22]. In the case of Korea, it is also considered that the first-year offspring of water deer, which is the species of the most roadkill occurred, leave their mothers and disperse during the period of May and June. This is consistent with the results of Kim et al. [23], who found that half of the roadkill that occurred in Korea in May and June were first-year-old male water deer.

Roadkill is caused by the close interaction of human and wildlife habitats worldwide [24]. Numerous accidents and various environmental impacts occurring globally make it difficult to predict roadkill. In order to analyze the causal relationship with roadkill, several factors such as traffic volume, land use, roads, and road infrastructure were studied [25–27]. In addition, since roadkill is an accident on the road, even the driver's understanding of the road can affect the occurrence of an accident. However, a simpler and more intuitive forecast is needed to establish mitigation measures. This paper analyzed the 15-year time series of roadkill data to identify regions, periods, and species that did not show decreasing trends in roadkill frequency. These regions, periods, and species identified represent priority targets for future management.

The trend analysis indicated that there is a pressing need to implement roadkill mitigation measures in Chungnam Province and the Capital Area. In Gangwon Province, the region with the highest number of roadkill accidents, as well as other areas including this area, there was a clear decreasing trend; by contrast, in the Capital Area and Chungnam Province, there was a significantly increasing trend in roadkill. The current and future status of roadkill frequency needs to be assessed as mitigation measures are implemented.

Targeted mitigation measures need to be implemented for wild boar, as wild boar roadkill significantly increased from 2004 to 2019 in the first and fourth quarters. In addition, no significant decreases in water deer roadkill were observed in all quarters with the exception of the fourth quarter; thus, special mitigation measures need to focus on the first to third quarters for water deer. A significant decrease in roadkill was observed for all other species in all quarters.

Although other studies analyzing roadkill have been conducted on highways and national roads in Korea, no studies to date have analyzed roadkill patterns on a nationwide basis over a long period as examined in this study. Trend analysis provides important quantitative insights aiding the prioritization of roadkill management. In this paper, spatial heterogeneity, specific management regions, specific management species, and specific management periods were analyzed in light of species characteristics. The technique used in this study could be used to provide basic data to ensure the efficacy of environmental policies and aid future policy decisions; because non-experts can easily understand the magnitude of the observed changes, the results of this analysis can provide important scientific information that might aid roadkill management activities.

Future study of spatial and temporal patterns could provide key information for the management and mitigation of roadkill [28]. Analysis of the patterns of expressway roadkill by region and animal species, and their relationships with factors such as animal density and traffic density, could provide new insights that could reduce roadkill.

5. Conclusions

In conclusion, data on 36,863 roadkill events that occurred on expressway routes managed by the Korea Expressway Corporation from 2004 to 2019 were analyzed. A simpler and more intuitive forecast by characterizing patterns of roadkill is important for prioritizing roadkill mitigation measures. Priority management targets for reducing roadkill on Korean expressways based on the results of this study are presented below. First, measures need to be taken to reduce roadkill on expressways in priority areas (e.g., Capital Area and Chungnam Province) and species during apparently sensitive periods (e.g., wild boar in the first and fourth quarters and water deer in the first through third quarters).

Author Contributions: Data curation, H.P.; Formal analysis, M.K.; Project administration, M.K.; Supervision, S.L. All authors have read and agreed to the published version of the manuscript.

Funding: This work was supported by Korea Environment Industry & Technology Institute (KEITI) through The Decision Support System Development Project for Environmental Impact Assessment, funded by MOE (2020002990006; 2021003360002). This research was supported by the NRF-2021R1A2C1011213; 2020R111A1A01058327. The authors also wish to thank the Korea Expressway Corporation for providing data.

Institutional Review Board Statement: Not applicable.

Informed Consent Statement: Not applicable.

Conflicts of Interest: The authors declare no conflict of interest.

References

- Hobday, A.J.; Minstrell, M.L. Distribution and abundance of roadkill on Tasmania highways: Human management options. Wildlife Res. 2004, 35, 712–726. [CrossRef]
- 2. Seo, C.; Thorne, J.H.; Choi, T.; Kwon, H.; Park, C.H. Disentangling roadkill: The influence of landscape and season on cumulative vertebrate mortality in South Korea. *Landsc. Ecol. Eng.* **2015**, *11*, 87–99. [CrossRef]
- 3. Kim, W.; Ahn, H.; Song, J.; Lee, J. Damage to vehicle collisions of wild animals due to habitat fragmentation. *Jinju Ind. Univ. Agric. Technol. Res.* **2001**, *14*, 97–110.
- 4. Lee, S.D.; Cho, H.S.; Kim, J.G. A study of wildlife roadkill in Joongang Highway. J. Environ. Impact Assess. 2004, 13, 21–31.
- 5. Coffin, A.W. From roadkill to road ecology: A review of the ecological effects of roads. J. Transp. Geogr. 2007, 15, 396–406. [CrossRef]
- 6. Jackson, N.D.; Fahrig, L. Relative effects of road mortality and decreased connectivity on population genetic diversity. *Biol. Conserv.* **2011**, *144*, 3143–3148. [CrossRef]
- Song, J.; Lee, K.; Ki, K.; Jun, I. The Efficiency and Improvement of the Highway Wild-Life Fences for Decrease of Mammals Road-kill -In Case of Manjong~Hongchun Section on Jungang Highway. *Korean J. Environ. Ecol.* 2011, 25, 649–657.
- Yue, S.; Pilon, P.; Cavadias, G. Power of the Mann-Kendall and Spearman's rho tests for detecting monotonic trends in hydrological series. J. Hydrol. 2002, 259, 254–271. [CrossRef]
- 9. Hamed, K.H. Trend detection in hydrologic data: The Mann–Kendall trend test under the scaling hypothesis. *J. Hydrol.* **2008**, *349*, 350–363. [CrossRef]
- 10. Mann, H.B. Nonparametric Tests against Trend. Econometrica 1945, 13, 245–249. [CrossRef]
- 11. Dietz, E.J.; Killeen, T.J. A nonparametric multivariate test for monotone trend with pharmaceutical applications. *J. Am. Stat. Assoc.* **1981**, *76*, 169–174. [CrossRef]
- 12. Hirsch, R.M.; Slack, J.R. A nonparametric trend test for seasonal data with serial dependence. *Water Resour. Res.* **1984**, 20, 727–732. [CrossRef]
- 13. Sen, P.K. Estimates of the regression coefficient based on Kendall's tau. J. Am. Stat. Assoc. 1968, 63, 1379–1389. [CrossRef]
- 14. Choi, J.; Lee, S. Application of Habitat Evaluation Procedure with Quantifying the Eco-Corridor in the Process of Environmental Impact Assessment. *Int. J. Environ. Res. Public Health* **2019**, *16*, 1437. [CrossRef] [PubMed]
- 15. Boitet, E.R.; Mead, A.J. Application of GIS to a baseline survey of vertebrate roadkills in Baldwin County, Georgia. *Southeast. Nat.* **2014**, *13*, 176–190. [CrossRef]
- 16. Canal, D.; Martín, B.; de Lucas, M.; Ferrer, M. Dogs are the main species involved in animal-vehicle collisions in southern Spain: Daily, seasonal and spatial analyses of collisions. *PLoS ONE* **2018**, *13*, e0203693. [CrossRef] [PubMed]
- 17. Fuller, R.J.; Gill, R.M.A. Ecological impacts of increasing numbers of deer in British woodland. *Forestry* **2001**, *74*, 193–298. [CrossRef]
- 18. Keken, Z.; Kušta, T.; Langer, P.; Skaloš, J. Landscape structural changes between 1950 and 2012 and their role in wildlife–vehicle collisions in the Czech Republic. *Land Use Policy* **2016**, *59*, 543–556. [CrossRef]

- 19. Carpio, A.J.; Apollonio, M.; Acevedo, P. Wild ungulate overabundance in Europe: Contexts, causes, monitoring and management recommendations. *Mammal Rev.* 2020, *51*, 95–108. [CrossRef]
- 20. Valente, A.M.; Acevedo, P.; Figueiredo, A.M.; Fonseca, C.; Torres, R.T. Overabundant wild ungulate populations in Europe: Management with consideration of socio-ecological consequences. *Mammal Rev.* **2020**, *50*, 353–366. [CrossRef]
- 21. Jakubas, D.; Rys, M.; Lazarus, M. Factors affecting wildlife-vehicle collision on the expressway in a suburban area in northern Poland. *North-West. J. Zool.* **2018**, *14*, 107–116.
- 22. Rodríguez-Morales, B.; Díaz-Varela, E.R.; Marey-Pérez, M.F. Spatiotemporal analysis of vehicle collisions involving wild boar and roe deer in NW Spain. *Accid. Anal. Prev.* 2013, 60, 121–133. [CrossRef]
- 23. Kim, B.; Lee, B.; Kim, Y. Korean Water Deer; National Institute of Ecology Press: Seocheon, Korea, 2016.
- 24. Pagany, R. Wildlife-vehicle collisions-Influencing factors, data collection and research methods. *Biol. Conserv.* **2020**, 251, 108758. [CrossRef]
- Gagnon, J.W.; Theimer, T.C.; Dodd, N.L.; Manzo, A.L.; Schweinsburg, R.E. Effects of traffic on elk use of wildlife underpasses in Arizona. J. Wildl. Manag. 2007, 71, 2324–2328. [CrossRef]
- Liu, Y.; Nieuwenhuis, M.; McCullagh, A. The Effect of Roadside Land-Use on the Occurrence of Deer Vehicle Collisions. *Ir. For.* 2018, 75, 8–25.
- 27. Pagany, R.; Dorner, W. Do crash barriers and fences have an impact on wildlife–vehicle collisions?—An artificial intelligence and GIS-based analysis. *ISPRS Int. J. Geo Inf.* **2019**, *8*, 66. [CrossRef]
- Ascensão, F.; Yogui, D.; Alves, M.; Medici, E.P.; Desbiez, A. Predicting spatiotemporal patterns of road mortality for medium-large mammals. J. Environ. Manag. 2019, 248, 109320. [CrossRef]